# Sumac Circle and Cedarwood Lane Improvements Special Service Area #107

## Welcome!

Resident Pre-Construction Meeting March 20<sup>th</sup>, 2024 6:15 PM



### Project Background: Sumac Circle and Cedarwood Lane

- Last Resurfaced 2001
- In 2020, petition submitted by residents for curb installation
- In 2021, Village balloted properties for curb installation
  - 17/24 votes were received in support for curb installation on Sumac/Cedarwood (24 Properties)
- Construction Year: 2024



### **Project Location and Limits**

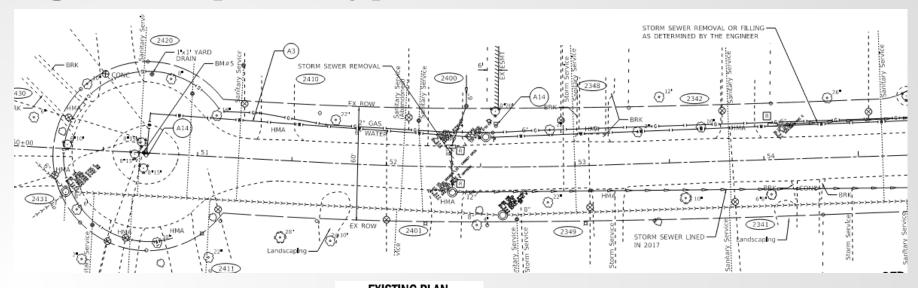
- Cedarwood Lane: From Linden Leaf Drive to Fir Street (approximately 600 feet)
- Sumac Circle: West Cul-De-Sac to East Cul-De-Sac (approximately 800 feet)
- All work to be completed within the public right-of-way
- Construction year: 2024



### Scope of Work and Benefit to Residents

- •Replacement of existing water main with new 8-inch diameter water main, including new 1 ½ -inch water services and new b-boxes
- Extend storm sewer system to cul-de-sacs and install additional inlets.
- Sanitary service replacements
- Roadway reconstruction with new asphalt pavement including new curb and gutter through SSA
- Driveway apron replacement (in-kind)
- Parkway restoration with sod

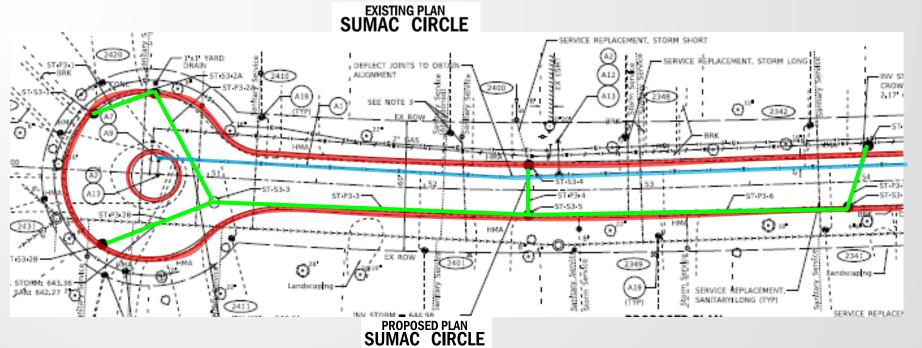
### Existing and Proposed Typical Plans: Sumac Circle



New Storm Sewer

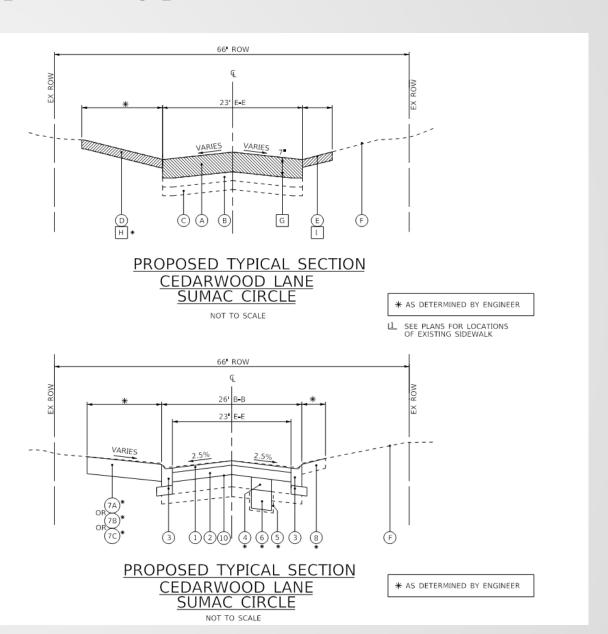
New Water Main

New Curb & Gutter



### **Existing and Proposed Typical Section**

#### EXISTING LEGEND HMA PAVEMENT (SEE NOTE 1) AGGREGATE BASE (10") CLAY SUBGRADE (D) DRIVEWAY SIDEWALK GROUND SURFACE PAVEMENT REMOVAL (SPECIAL) - 7" DRIVEWAY REMOVAL (INCLUDED IN DRIVEWAY REMOVAL AND REPLACEMENT) SIDEWALK REMOVAL (INCLUDED IN SIDEWALK REMOVAL \* AND REPLACEMENT) ITEM TO BE REMOVED PROPOSED LEGEND HOT-MIX ASPHALT SURFACE COURSE, MIX "D", N50 - 2" HOT-MIX ASPHALT BINDER COURSE, IL-19.0, N50 - 5" CONCRETE CURB AND GUTTER CONSTRUCTION, TYPE M-3,12 (10" MIN GUTTER FLAG DEPTH; DEPRESSED AT DRIVEWAYS) AGGREGATE BASE COURSE REMOVAL AND REPLACEMENT, 6" GEOTECHNICAL FABRIC FOR GROUND STABILIZATION \* REMOVAL AND DISPOSAL OF UNSUITABLE MATERIAL; AND AGGREGATE SUBGRADE IMPROVEMENT (6 MIN) (SEE NOTE 4) CONCRETE DRIVEWAY REMOVAL AND REPLACEMENT \* HOT-MIX ASPHALT DRIVEWAY REMOVAL AND REPLACEMENT \* BRICK PAVER REMOVAL AND STOCKPILING (SPECIAL) \* TOPSOIL, FURNISH AND PLACE 4"; AND SODDING \* CONCRETE SIDEWALK REMOVAL AND REPLACEMENT OR SIDEWALK CONSTRUCTION (5°, THICKEN TO 6° AT DRIVEWAYS) PREPARATION OF BASE



### **Estimate Project Costs**

### TOTAL Project Cost - \$1,401,000

Storm Sewer – \$348,000 Water Main Replacement – \$396,000 Sanitary Sewer – \$72,000 Pavement and Parkway Restoration – \$383,000 Curb & Gutter – \$203,000

- Resident estimated cost-shared amounts
  - Curb & Gutter SSA 107 (distributed amongst 24 properties) = \$82,000
  - \* Resident share includes 4% contingency

**Note:** These costs are estimates. Actual costs will be based on final quantity and the loan interest rate. SSA payments are calculated based on the Equalized Assessed Values for each property and redistribute by Cook County on the annual basis through the property tax bill

#### Sample Resident Cost (20 year term) 6% interest rate

#### **Sumac-Cedarwood Improvement Project Estimated SSA Projects Costs Project Scope Includes Curb and Gutter**

Homeowner Costs-

(including 4%

Total Homeowner's Total Homeowner's Semi-Annual Payment Annual Payment

SSA Finance Payment-

TOTAL HOMEOWNER SSA COSTS \$

82,000.00 contingency) 82,000.00

\$5,511.69 11,023.38

Finance Calculations-

50% of curb and gutter related items \$

SSA Interest Rate % 6 Number of payments per year

Average Cost Per Home Per Year \$459.31

Repayment term (years) 10 24 Total number of lots

Property Specific Estimated Project Cost-

PIN#	Property Address		Cook County Assessor	PIN % of	Improvement Cost	Estimated Semi-Annual	<b>Estimated Annual</b>
			Assessed	Total AV	For Each Property	Payment	Payment
			Valuation (2021 values)			(10 year term)	(10 year term)
04-34-202-087-0000	2411	Sumac Cir	129,981.00	3.69%	3,027.75	203.51	407.02
04-34-202-031-0000	2316	Sumac Cir	139,547.00	3.96%	3,250.57	218.49	436.98
04-34-202-043-0000	2342	Sumac Cir	133,020.00	3.78%	3,098.54	208.27	416.54
04-34-202-083-0000	2410	Sumac Cir	139,247.00	3.96%	3,243.59	218.02	436.04
04-34-202-028-0000	2325	Fir St	127,176.00	3.61%	2,962.41	199.12	398.24
04-34-202-047-0000	2335	Sumac Cir	137,506.00	3.91%	3,203.03	215.29	430.59
04-34-202-048-0000	2330	Linden Leaf Dr	119,438.00	3.39%	2,782.16	187.00	374.01
04-34-202-081-0000	2430	Sumac Cir	257,902.00	7.33%	6,007.51	403.80	807.60
04-34-202-045-0000	2349	Sumac Cir	189,816.00	5.39%	4,421.53	297.20	594.39
04-34-202-034-0000	2323	Sumac Cir	122,798.00	3.49%	2,860.43	192.27	384.53
04-34-202-029-0000	2324	Sumac Cir	115,796.00	3.29%	2,697.32	181.30	362.61
04-34-202-035-0000	2320	Linden Leaf Dr	130,623.00	3.71%	3,042.70	204.52	409.03
04-34-202-084-0000	2400	Sumac Cir	220,281.00	6.26%	5,131.17	344.90	689.79
04-34-202-044-0000	2348	Sumac Cir	118,811.00	3.38%	2,767.55	186.02	372.05
04-34-202-088-0000	2401	Sumac Cir	132,323.00	3.76%	3,082.30	207.18	414.36
04-34-202-032-0000	2317	Sumac Cir	195,728.00	5.56%	4,559.24	306.45	612.91
04-34-202-042-0000	1120	Cedarwood Ln	136,260.00	3.87%	3,174.01	213.34	426.69
04-34-202-041-0000	2335	Fir St	123,600.00	3.51%	2,879.11	193.52	387.04
04-34-202-085-0000	2431	Sumac Cir	158,092.00	4.49%	3,682.56	247.53	495.05
04-34-202-046-0000	2341	Sumac Cir	164,374.00	4.67%	3,828.89	257.36	514.72
04-34-202-033-0000	2319	Sumac Cir	134,704.00	3.83%	3,137.76	210.91	421.81
04-34-202-086-0000	2421	Sumac Cir	123,234.00	3.50%	2,870.58	192.95	385.90
04-34-202-030-0000	2318	Sumac Cir	136,344.00	3.87%	3,175.96	213.47	426.95
04-34-202-082-0000	2420	Sumac Cir	133,656.00	3.80%	3,113.35	209.27	418.53
		TOTALS	\$ 3,520,257.00	100.00%	\$ 82,000.00	\$ 5,511.69	\$ 11,023.38

Note: These costs are estimated and shown for reference only. Actual resident costs will be administrated by Cook County based on Equalized Assessed Value (EAV)

### Tentative Schedule and Next Steps

Dates	Steps		
October 16, 2023	Design Open House Meeting (Today)		
November 7, 2023	First consideration of an ordinance proposing the establishment of SSA		
November 21, 2023	Second consideration of an ordinance proposing the establishment of SSA 107		
December 11, 2023	Notice to be sent to newspaper regarding public hearing		
December 21 , 2023	Public Notice – notice of Public Hearing for SSAs		
December 21, 2023	Certified mail sent to area residents regarding Public Hearing		
January 9, 2024	Public Hearing (start of 60-day period)		
January 9, 2024	First consideration of an ordinance establishing SSA 107		
January 23, 2024	Second consideration of an ordinance establishing SSA 107		
March 11, 2024	End of 60 day waiting period & ordinance effective date		
February 20, 2024	Contract Award		
March 20, 2024	Pre-construction meeting with residents		
May 6, 2024	Start of construction		
July 26, 2024	Anticipated Construction Completion Date		

### **Tentative Construction Schedule**

Construction Activity	Duration	Completion Time
Pre –Construction meeting		Today – March 20, 2024
Anticipated start date		May 6, 2024
Water main replacement	2 to 3 weeks	Mid to Late May
Water and sewer service installation	2 to 3 weeks	Late May to Early June
Storm sewer installation	2 to 3 weeks	Early to Mid June
Pavement removal, and install sub-grade	1 to 2 weeks	Mid June to Late June
Install curb and gutter	1 week	Early July*
First Layer of Asphalt paving	1 to 2 days	Early July
Landscape restoration	2 weeks	Mid July
Final Layer of Asphalt paving	1 to 2 days	Late July
Anticipated completion date	Late July	

<sup>\*</sup>Village and Contractor will ensure all resident have access to their driveways for 4<sup>th</sup> of July Weekend

### Resident's FAQ's

#### If my driveway is damaged, will it be fixed or replaced?

• Sections of private driveways located in the public right-of-way will be replaced if damaged during construction with the exception of edging materials and brick paver driveways. Reimbursement is available for reinstallation of brick pavers with the driveway apron located in the public right-of-way or brick paver driveway aprons can be replaced with concrete or asphalt aprons as part of the project.

#### Will my driveway be closed during construction?

• Private drives will be accessible the majority of the time during construction. If your driveway needs to be closed, notice will be provided to allow adequate time to make arrangements.

#### Will the parkway be restored after construction is completed?

• Parkway areas disturbed by construction will be restored with sod during the last stage of construction. Please note that residents are responsible for the removal of private items located within the public parkway such as landscaping features, fencing, boulders, sprinklers, planters, etc. These items will not be replaced if damaged.

#### Will garbage pick up or bus pickup & drop off be impacted?

- The garbage service in your neighborhood will not be impacted during construction.
- Before bus routes are impacted, the school, bus company, and residents will be notified in advance of any alternate bus pick up and drop off.

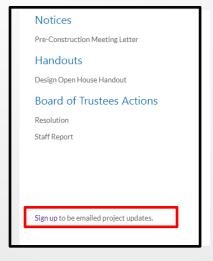
### **Project Updates**

- 1. Navigate to <a href="https://www.glenview.il.us/Pages/Default.aspx">https://www.glenview.il.us/Pages/Default.aspx</a>
- 2. Select Traffic & Transportation > Construction Projects



- 3. Scroll down to 2024 Public Improvements Project List and select Hawthorne Lane Improvements
- 4. Scroll down to Notification Signup and you will fill out a quick survey to receive project updates





https://www.glenview.il.us/Pages/24SumacAn dCedarwood.aspx

- Sign up to receive weekly updates at the link listed above
- Keep your eyes open for hand-delivered letters and door hangers throughout the project

#### Contact Us

#### **Construction Project Manager**

Eric Pugh

Email: epugh@glenview.il.us 847-904-4235

#### **Construction Inspector**

Dayvohn Braxton

Email: dbraxton@glenview.il.us 847-904-4238

#### **Senior Project Manager**

Thomas Hagerty

Email: thagerty@glenview.il.us 847-904-4421

If you consider doing work on your private property, a permit is required for:

- New driveway
- Private drain and connection to public sewer

#### Get more information here:

https://www.glenview.il.us/ /Pages/Building-Permits.aspx